# Metadesigning the urban space/environmental system. Inter- and trans-disciplinary issues

ESSAYS AND VIEWPOINT

### Filippo Angelucci,

Department of Architecture, G. d'Annunzio University of Chieti-Pescara, Italy

filippo.angelucci@unich.it

Abstract. Deindustrialisation and urban densification are shifting the vitality of the city into private spaces. Once places of socialisation and participation, public spaces are now areas of conflict, risk and separation. The horizon for regenerating and revitalising urban public space is not only technical, but also transdisciplinary and socio-technological-environmental.

The essay reconsiders unbuilt urban space as a space/environmental system; an interface between people, technologies, nature and society that favours a more context-sensitive and responsive project.

The text highlights new roles for the metadesign process by working with material, connective, functional and relational dimensions, new vectors of urban metamorphosis and eco-relational qualities of future public spaces.

Keywords: Urban transition; Space/environmental system; Technological-environmental metadesign; Regulatory interfaces.

### Urban transitions and the dissolution of public space

Processes of economic, territorial and political deindustrialisation are signalling the end of

the modern idea of the city. Nonetheless, cities continue to attract those seeking better employment opportunities, economic stability and socio-cultural occasions. The global urbanised population is expected to reach 68% by 2050 and 85% by 2100 (UN, 2019).

The end of the modern city will also signal another inversion. Growing environmental problems and the need to limit the consumption of natural resources and pollution mean that demographic concentration moves hand in hand with a re-densification process of urban areas that responds to two issues.

The first regards the compensation of ecological-environmental imbalances generated by extensive urban growth through focused and selective densification (Kiang Heng and Malone-Lee, 2010; Munoz, 2012). The second concerns the possibility of welcoming flows of migrants fleeing the climatic, economic and geopolitical instabilities plaguing the globe.

Re-densification of the city can also generate a number of criticalities. The concentration of buildings often attacks the open spaces of sprawling urbanisation, reactivating the consumption of soil and the saturation of the urban fabric. Demographic-functional *mixité* has negative effects on urban vitality, concentrated in increasingly more exclusive enclaves. Public spaces tend to lose part of their value; incorrectly designed, they are transformed from spaces of social interaction and participation into territories of risk, conflict and separation.

Deindustrialisation and urban re-densification can trigger a broader dissolution of the city's public spaces. However, a loss in the meaning and functionality of urban public space can also be identified in altered interactions between people and the city caused by a *surplus* of digital technologies (e.g. Lavasa, Masdar City, New Songdo City, Ordos, PlanIT Valley, Santander).

Farinelli posits that the modern concept of space and thus also of urban space was built on the reiteration of homogeneities, isotropies and continuities (Farinelli, 2009). The spread of new digital devices means that we are constantly hyper-connected with a multiplicity of places in a global information network that ruptures

the perceptive and cognitive constants of space (Henaff, 2008). Increasingly more interactive, we inhabit smart cities designed to simplify everyday activities. Yet this hypertrophy of information-communication is also diminishing the need for public spaces and reducing the physical-cognitive capacities required to make use of them (Sennett, 2018).

The field of design is still far from identifying trajectories for reintegrating public spaces within the real processes of inhabiting the city. It continues to propose strategic forecast planning for management and procedures, reiterating univocal top-down solutions. It is limited to the technological assessment of effects induced by deterministic interventions. Design remains trapped in the resolution of individual problems and the development of specific services and products.

Urban public spaces have become the field of disharmonic design incursions, from above and below. Transformed into a «no man's land» (Giallocosta, 2006), it must, instead, be entirely reimagined, starting from its multiple and synchronic identities. The public spaces of contemporary cities are characterised by a complex dendritic and heterogeneous structure made of absences, incisions, natural elements, residual conditions, margins and shifting boundaries (Gausa, 2003). The flow of continuous urban transitions is one of voids, intervals, in-betweens, third landscapes, heterotopias, liminal spaces, edges and fringe areas.

This situation reveals the importance of reinterpreting urban space as a "place/non-place" of co-evolution between man-nature-technology (Dierna and Orlandi, 2005), as a perennially new spatial-temporal infrastructural system (Easterling, 2014).

For the field of design this challenge assumes an inter/trans-disciplinary value that cannot develop as a "phenotypic" definition of closed and predetermined forms. Instead, there is a need to reconnect the different skills and trajectories of environmental, urban, landscape, technological and architectural design. We must work with "genotypic" codes that permit investigations, hypotheses and forecasts of the multiple potentialities of public space as a system of relations that is inhabited, perceived and imagined (Tagliagambe, 2018).

For a redefinition of public space as a space/environmental system

With the transition from the modern to the contemporary city, the urban environment increasingly resembles the

*metapolis* hypothesised by Ascher or Gausa: a matrix of relations generating multiple combinations of functions, uses, practices and behaviours. The *metapolis* questions the modern notion of void space between homes. Public space is no longer an absence of the built, but takes on a meta-spatial connotation (Ascher, 2001; Gausa, 2003).

Considering public space as meta-space means reconsidering

the systemic interpretation adopted to describe, analyse, design and manage it. The vision rooted in construction, based on the dualism between stable entities (technological system) and variables (environmental system), is now unsuited to the complexity of contemporary public spaces.

There is a need to reinforce a multidimensional vision of public space through cross-systemic design processes. Diverse texts highlight the multidimensionality of public space and the progressive increase in its relations with the social, individual, ecological, economic and cultural variables of context.

Some studies (Friedman, Habraken, Lydon) present public space as an interacting system that transcends the clear separation between private realm, public city, and the authorial and unidirectional vision of design (e.g. *Paris Olimpic Ville Spatiale* models, NACTO guidelines). In other fields (Appleyard, Cullen, Glazer, Mantho), public space is conceived as a system that activates ecologies, loops and supply chains that interrupt the traditional opposition between city, nature and inhabitants (e.g. Project for Public Space experiences, *Helsinki Accessibility Plan, Rotterdam Climate Change Plan*). Other studies (Gehl, Landry, Lynch) investigate public space as a system that generates well-being, comfort, safety and health for the city's inhabitants, exploring different codes and practices of perception, participation, identity and use (e.g. Gehl *Soft City* principles, *The City at Eye Level* projects).

What emerges from these disciplinary contributions is above all the necessity to clearly state what the public space of the city 'no longer is'.

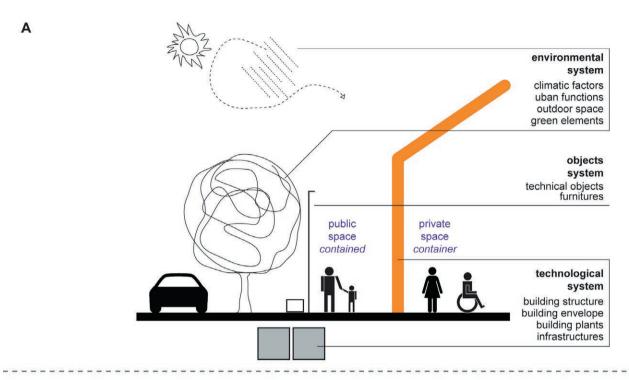
Public space is no longer a container, delimited by buildings, of con-figuratively stable objects, infrastructures and people. More than the expression of community life, it is meta-place for the coexistence of public and individual dimensions existing in a spacetemporal continuum with strongly blurred edges. It is difficult to distinguish between localised physical space and immaterial global space. Furtherm ore, public space cannot be manipulated by representing functional typologies from the past, as it is influenced by the continuous instabilities and unpredictability of the environment. It cannot be designed using closed forms. Its transformability must be open, dialogic and process-based. Finally, it cannot be re-imagined using dichotomic logics of deduction/induction, topdown/bottom-up, universal/specialised, public/private (Fig. 1a). Working on the regeneration of urban public space means considering horizons for design that are not only technical-constructive but also technological-environmental. This hypothesis does not exclude the ability to measure the response to progressively more hybrid and complex problems-requirements frameworks; at the same time, however, it never loses sight of the centrality of the multiple configurations that contemporary public space can assume in the short-, medium- and long-term.

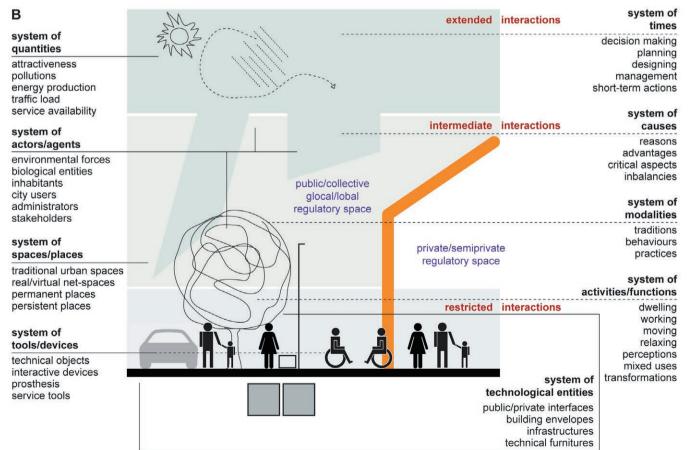
The system of urban meta-spaces should be redefined as a space/

environmental system (SES): a regulatory cross-systemic entity influencing culture, behaviour, perception, ecology, socio-economics and decision-making to improve conditions of co-habitation in the city. More specifically, it is a question of rethinking the unbuilt parts of the city as an intermediate device for extending levels of interaction/adaptation between urban components and defining alternative context-sensitive and responsive scenarios of sustainability, as well as introducing inhomogeneities, anisotropies and discontinuities.

The notion of SES generates at least nine regulatory sub-systems (Fig. 1b):

- the system of actors/agents interacting and changing within the SES including: inhabitants, city users, administrators, stakeholders, biological-vegetal entities and the whole of environmental forces;
- the system of activities/functions characterised, other than by dwelling, working, moving and relaxing, by the coexisting processes of perception, mixed use and transformation involving multiple public and/or private levels of SES;
- 3. the system of spaces/places that integrates traditional urban space, as each inhabitable entity of the SES is a real/virtual space within globalised networks, as well as a locus of identity defined by permanent and persistent local elements;
- 4. the system of times linked to both the composite/long-term timelines of decision-making, planning, designing and managing the SES, and the ordinary/short-term timelines of using, modifying and adapting the city;
- the system of causes, including the multiple questions, reasons and advantages deriving from the appropriate use of the SES, together with the imbalances and unpredictability, which can determine inappropriate use or abandonment;
- the system of modalities relative to the multiple traditions, behaviours and practices employed by actors/agents to explore, remember and use the SES, in a continuous search for conditions to improve and/or optimise inhabitability in a changing context;
- the system of tools/devices, including technical objects, machinery and prostheses as interactive entities, which can enable/disable individuals and communities and generate forms of inclusion/exclusion (WHO, 2006);
- 8 the system of quantities, to ensure that the interaction between nature, people, society and technologies can affect urban performance (touristic attraction, emissions of pollutants, energy productions, traffic loads, service availability);
- 9. the system of technological entities, which includes relational interfaces between public and private spaces as transportation infrastructures, building envelopes and technical furniture.





01

## The metamorphosis of the space/environmental system

Considering the urban SES as a meta-spatial entity that changes according to varia-

tions in context also means repositioning the very meanings and objectives of designing public space<sup>1</sup>.

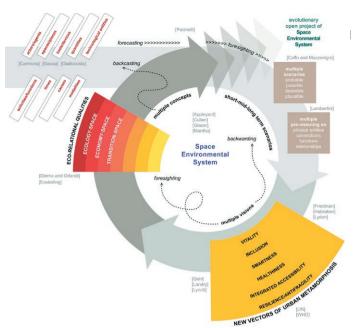
The phase of metadesign once again assumes a central role in identifying more horizons of interaction between technologies, nature, individuals and societies. This condition prospects innovative implications for the entire design process (Fig. 2).

The designer passes from being an authorial figure to coordinator, co-director and harmoniser of processes of listening to, caring for and transfiguring needs, projects and transformations. The role of design technologies changes: the spread of digital innovations generates a constant flow of knowledge and feedback involving expert and diffuse designers. The co-participation of multiple actors, with different needs and skills, nurtures inter/trans-disciplinary dialogue. The opposition between synthesis-deduction and analysis-induction becomes ephemeral as it prospects a more experimental abductive framework, in which players are users, producers, designers and operators. There is also a change in levels of design modelling that, from simple forms of description, become narrative projections at multiple levels of relations (areas, units, sub-units).

The experience of metadesign becomes fundamental for moving beyond forecasting-based processes that determine 'what' will likely occur in public space. The metadesign of the urban SES becomes a multi-dimensional experience that extends into the exploration of diverse alternatives for the future, between foresighting and backwarding. This new cognitive condition is feasible for at least three reasons (Pacinelli, 2012; Caffo and Muzzonigro, 2018): exploring multiple scenarios of evolution (probable, possible, desirable, plausible); projecting more visions for dwelling, communicating, accessing, crossing and pausing in public space; defining more concepts to enable multiple quality of life levels.

Regarding the first aspect, future scenarios for the evolution of the SES can be explored by moving beyond a strategic-programmatic approach. It is important to focus not only on strategic scenarios, but to explore the tactical medium-term possibilities between long-term projections and short-term final design. The practice of foresighting can extend the exploration of scenarios to the multi-dimensional and implementation pre-visioning of the evolutionary configurations of the SES and its sub-systems. In this direction, it is possible to involve, in a synchronic manner: physical-material entities (actors, bodies, factors of context, objects), potential material links (processes, supply chains, cycles), new and unpredicted functional challenges (moments of sharing, cooperation, reduction), consolidated and/or innovative immaterial relations (communications, educational processes, information).

Regarding the development of a design vision, the practice of abductive metadesign makes it possible to forecast the evolution of the



SES by comparing data, information and objective knowledge with perceptions, experiences and subjective know-how. This requires multiple visions (Lambertini, 2008) of process, both performative and relational, that explore areas exerting pressure on the SES and modifying the traditional idea of urban public space. Public space must be tested through its principal vectors of metamorphosis, resulting from new paradigms of urban sustainability (e.g. *Resilient Cities, Agenda 2030, Inclusive Cities, Healthy Cities*). From the phase of metadesign, the SES must, therefore, incorporate multiple degrees of performative redundancy; each of its sub-systems must have regulative-adaptive capacities of anti-fragility, healthiness, inclusion, integrated accessibility, resilience, smartness and vitality.

A third reason regards activities of metadesign conceptualisation. There is a need to explore more concepts in order to transfer the idea of quality into public space, interpolating parametric-performative elements (norms, guideline criteria), morphological-reactive entities and eventual retroactive processes that may also entail re-visions of the visions. The quality of the SES has value not only in morpho-generative terms with respect to the urban environment, but also as the eco-relational meaning of space and οίκος. In other words, the SES must have the capacity to: produce, maintain and regenerate the natural resources essential to the life of urban communities (economy-space relationships); innovate the uses and modifications of common goods, delineating horizons of compatibility between inhabiting cultures and urban space (ecology-space relationships); and interface physical, connective and functional urban variables to mediate evolving anthropic-natural dynamics (transition-space relationships).

Considering the urban SES as a meta-system of intermediate regulating spaces in continuous transition, the metadesign process will also assume a dynamic character and shed its traditional uni-directionality. The goals of the metadesign can no longer assume a static connotation, as it is indissolubly bound to the variability of ecological-environmental structures linked both to the adaptation of inhabitants-users and to the transformation of spaces and technologies.

This rising complexity of metadesign goals requires that we no longer employ closed and univocally defined forms or hypotheses/ solutions that only facilitate, simplify and standardise. The public space of the city must be investigated and confronted in all its intrinsic complexities, diversities and levels of adaptation.

The inter/trans-disciplinary dialogue that can be established by the urban SES opens up toward considerations and forecasts of possible future alternatives for urban public space. In these future explorations, the design process develops and evolves around the metamorphoses of equilibria between perceptive, social, visual, functional, chronological and morphological aspects (Carmona *et al.*, 2003).

These continuous transitions and shades of collective co-existence in the city appear to re-open the debate not only on the central role of the metadesign of public space, but also of its cultural, social and political role so that we can once again attribute the built urban environment with the Isocratic definition of *psychè poleos*, the "soul" of the city.

#### NOTES

<sup>1</sup> This paragraph summarises methodological reflections on the metadesign process resulting from research experiences conducted by the author in inter/trans-disciplinary teams: Chieti\_Lab 2014/15, Pescara International Summer School 2015 and 2016, LIMEN 2017/18, RE-Live 2019, RE-live 2020.

#### REFERENCES

Ascher, F. (2001), Les nouveaux principes de l'urbanisme, Édition de l'Aube, Paris, France.

Caffo, L. and Muzzonigro, A. (2018), *Costruire futuri*, Bompiani/Giunti, Milan, Italy.

Carmona, M. et al. (2003), Public Places-Urban Spaces. The Dimensions of Urban Design, Architectural Press, New York, USA.

Dierna, S. and Orlandi, F. (2005), *Buone pratiche per il quartiere ecologico*, Alinea Editrice, Florence, Italy.

Easterling, K. (2014), Extrastatecraft. The power of infrastructure space, Verso, London, United Kingdom.

Farinelli, F. (2009), La crisi della ragione cartografica, Einaudi, , Turin, Italy.

Gausa, M. (2003), "Metapolis", in Gausa, M. et al. (Ed.), The Metapolis Dictionary of Advanced Architecture, Actar, Barcelona, Spain, pp. 430-431.

Giallocosta, G. (2006), "L'approccio sistemico nella gestione di fenomenologie interscalari", in Di Battista, V., Giallocosta, G. and Minati, G. (Eds.), *Architettura e approccio sistemico*, Polimetrica, Milan, Italy, pp. 119-126.

Henaff, M. (2008), La ville qui vient, Édition de l'Herne, Paris, France.

Kiang Heng, C. and Malone-Lee, M.C. (2010), "Density and urban sustainability: an exploration of critical issues", in Ng. E. (Ed.), *Designing High Density Cities*, Earthscan, London, United Kingdom., pp. 41-52.

Lambertini, A. (2008), "A conversation between Giampaolo Proni e Raffaella Trocchianesi", *Rivista*, January-June 2008, pp. 49-60.

Munoz, F. (2012), "L'urbanistica dell'intensità. Quattro strategie per trasformare l'urbanizzazione diffusa in città", in Angrilli, M. (Ed.), *L'urbanistica che cambia. Rischi e valori*, Franco Angeli, Milan, Italy, pp. 19-24.

Pacinelli, A. (2012), "I metodi della previsione", in Arnaldi, S. and Poli, R. (Eds.), *La previsione sociale*, Carocci Editore, Rome, Italy, pp. 149-163.

Sennett, R. (2018), *Building and dwelling. Ethics for the city*, Penguin, London, United Kingdom.

Tagliagambe, S. (2018), *Il paesaggio che siamo e che viviamo*, Castelvecchi, Rome, Italy.

United Nations (2019), World Urbanization Prospects 2018 Highlights, United Nations, New York, USA.

WHO (2006), International Classification of Functioning Disabilty and Health, Erickson, Geneve.